



Ours Keep

Celebrating 75 Years of the East Bay Regional Park District

2009 Calendar






Lake Chabot Regional Park. Then and now...

Lake Chabot was built by Anthony Chabot, the "Water King," in the early 1870s at the same time his company was building Lake Temescal. Lake Chabot was built as a primary water source for the East Bay and was closed to recreation for 91 years. Today it is regularly stocked with trout and catfish, and boating is as popular as it was when the lake opened for recreational uses in the 1960s (inset). The annual spring fishing derby is a popular event, and the park offers more than 20 miles of hiking trails, which connect to an additional 70 miles in the adjoining Anthony Chabot Regional Park and family campground.

Sunday	Monday	Tuesday	Wednesday	Thursday	Friday	Saturday
		Kile Challe Horizona	Trails Challenge Hikes for All Seasons Likes for All Seasons Description of the seasons East Bay Regional Park Dist Celebrative 75 steas	15 New Year's Day	2	3
4	5	6	7	8	9	10
	12	13	14	15	16	17
18	Martin Luther King Jr. Day Celebration and Cleanup at MLK Jr. Shoreline	20 Inauguration Day	21	22	23	24
25 Big Break Bird Watching Blitz	26	27	28 Burrowing Owl Buddies Volunteer Project at Martin Luther King Jr.	29	30	31

January 2009







Tilden Historic Carousel. Then and now....

Each year 150,000 visitors enjoy the 1911, National Register-listed Hershell-Spillman "Menagerie Edition" Carousel, one of only two still operating in the U.S. Since its arrival in Tilden Regional Park in 1948, the carousel has delighted visitors with its 59 hand-carved and hand-painted animals. The East Bay Regional Park District operated a second carousel from 1953 to the mid 1960s, the smaller version (inset) entertaining young and old alike at Roberts Regional Recreation Area in Oakland.

February 2009


Sunday	Monday	Tuesday	Wednesday	Thursday	Friday	Saturday
75 Birds in a Day Hike at Alameda Creek	عالی کردی Groundhog Day	3	4	5	6	7 Restoration Rangers Volunteer Project at Quarry Lakes Family Boat Cruise at Big Break
8	9	10	II Burrowing Owl Buddies Volunteer Project at Martin Luther King Jr.	12 Lincoln's Birthday	13	St. Valentines Day
15	I6 President's Day and Washington's Birthday	17	18	19	20	21 Forest of the Future Volunteer Project at Coyote Hills Trails Challenge: Bike 'n Bird Watch at Crab Cove
22	23	24 Fat Tuesday	25	26	27	28
Constant of the		Tac Tuesday				











Equestrians in the Parks. Then and now...

Horseback riding has been a popular outdoor activity in the parklands since the East Bay Regional Park District's inception. Roberts Regional Recreation Area had a childrens' pony ride in the 1950s (inset). Today, with its surrounding privately run stables, Diablo Foothills Regional Park in Walnut Creek is a favorite among equestrians, who love to stray into the adjacent Mount Diablo State Park.

Sunday	Monday	Tuesday	Wednesday	Thursday	Friday	Saturday
Parek'n It Dav CAMP	2	3	4	5	6	7 Quail Rangers Volunteer Project at Contra Loma
Registration opens for Park'n It Day Camp						Black Diamond Mines Open House
8 Black Diamond Mines Open House Daylight Saving Time Begins (set clocks ahead one hour)	9	10	II	12	13	14
15	16	17 St. Patrick's Day	18	Photo: Eric Nicholas	20 First Day of Spring	21 Quail Rangers Volunteer Project at Contra Loma
22 Trails Challenge: Bike 'n Bird Watch at Crown Beach	Photos. Eric Nicholas	24	25	26	27	28 Earth Hour (Turn off light for an hour at 8 рм)
29	30	31			V	Vhale Watching Season.

March 2009




Redwood Regional Park. Then and now...

The East Bay Regional Park District held its official opening ceremonies at Redwood Regional Park's Redwood Bowl on Oct. 18, 1936. Hundreds of citizens enjoyed the festivities, which included appearances by the University of California Marching Band, the Cal Glee Club and Treble Clef Society, high school bands, an R.O.T.C. battalion, and numerous equestrian groups. Redwood Bowl today (inset) is a verdant, peaceful oasis set amidst Oakland's busy metropolitan area.

April 2009

Sunday	Monday	Tuesday	Wednesday	Thursday	Friday	Saturday
	C Work Camp in Wildca	t/Tilden Regional Parks.	I April Fool's Day	2	3	4 Tartan Day Scottish Festival at Ardenwood Egg Scramble Hunt at Crown Beach
5	6	7	8	9	10 Good Friday	II I,000 Hummingbird Ceremony at Coyote Hills Hole-in-the-tree-Gang Project at Coyote Hills Sunol Wildflower Festival
12 I,000 Hummingbird Ceremony at Coyote Hills Easter Egg Roll at Ardenwood	13	14	15	16	THE DISTRICT FOR THE DI	18 Fresh Tracks Hike at Black Diamond Mines Plant Sale at Regional Parks Botanic Garden Outdoor Adventure Faire at Shadow Cliffs
19	20	21	22	23	24	25 Earth Day Riparian Re-Leaf Volunteer Project at Diablo Foothills Butterfly and Bird Festival at Coyote Hills
26 Sheep Sheering Day at Ardenwood Earth Day Open House at Sunol	27	28	29	30 del Tree Planting District-wide	Team Heros plant native	e trees at Quarry Lakes.



Neptune Beach/Crown Memorial State Beach. Then and now...

Neptune Beach (above and below), as it was called from 1917 to 1939, had been a resort since the 1880s. The amusement area, known as the "Coney Island of the West," had a public beach, two large swimming pools, an 8,000-seat stadium, a ballroom, and carnival rides like the "Whoopee" roller coaster. The popular Alameda Island swimming beach today (inset), at 2.5 miles the longest stretch of sandy beach on San Francisco Bay, is flanked by the Crab Cove Marine Conservation Area and visitor center on the northern cove, and the Elsie Roemer Bird Sanctuary along the southern shoreline.

_						
Sunday	Monday	Tuesday	Wednesday	Thursday	Friday	Saturday
					I	2
		Cinco de Mayo	Nesting Bird Surveys Volunteer Project at Martin Luther King Jr.		8 Classical Concert at the Cove at Crab Cove	9 Least Tern Colony Monitors Volunteer Project at Hayward Regional Shoreline Mother's Day Tea at Ardenwood
10 Mother's Day Programs at Ardenwood Mother's Day Open House at Black Diamond Mines	II	12	13	14	15 Registration opens for Summer Day Camp at Tilden Nature Center Bay Area Storytelling Festival at Kennedy Grove	16 Fresh Tracks Hike Hike to Mission Peak Bay Area Storytelling Festival at Kennedy Grove
17 Fire Truck Day at Ardenwood Bay Area Storytelling Festival at Kennedy Grove	18	19	20 Nesting Bird Surveys Volunteer Project at Martin Luther King Jr.	21	22	23
	25 Memorial Day Open House at all Vistor Centers	26	27	28	29	30

May 2009




Black Diamond Mines Regional Preserve. Then and now...

Rose Hill Cemetery, a popular hiking destination today, was a protestant burial ground for the five nineteenthcentury coal mining communities that comprise today's Black Diamond Mines Regional Preserve in Antioch. The historic cemetery serves as a monument to the men, women, and children who died in the harsh living and mining conditions of the era. Park District Naturalist Carleen Bruins (inset) described the cemetery's history to schoolchildren circa 1975 just as educational programs today utilize the cemetery and the park's underground visitor center to interpret the park's coal- and sand-mining past.

Sunday	Monday	Tuesday	Wednesday	Thursday	Friday	Saturday
	I	2	3	4	5	6 Rail Habitat Helpers at Point Pinole Green Scene Fair and Expo at Middle Harbor Bay Trail Anniversary Hayward Shoreline
7	8	9	10	II	12 Concert at the Cove at Crown Beach	13 Aquatic Season Begins Sand Castle Building Contest at Crown Beach Aquatic Movie Night at Contra Loma
14 Flag Day	15	16	17	18	19 Invited and the	20 K DISTRICT Fresh Tracks Hike at Sunol
21 First Day of Summer Father's Day	22	23	24	25	26	27
28 Return of the Terns at Crab Cove	29	30	Piraco: George Vivern Solifection		Mine	ers and families, c. 1880.

June 2009



Morgan Territory Regional Preserve. Then and now...

Relics of Morgan Territory Regional Preserve's ranching past are evident throughout the eastern Contra Costa County preserve. Morgan Territory is named for Jeremiah Morgan, born in Alabama in 1818. Morgan became a Forty-Niner in 1849 when he emigrated to California and briefly mined for gold. He left California for Iowa but returned with his family in 1853. In 1857 he started a ranch in the area that today bears his name after having seen the land while on a hunting expedition. The Cleese family (inset and below) was photographed in today's Morgan Territory sometime near the turn of the century.

July 2009

Sunday	Monday	Tuesday	Wednesday	Thursday	Friday	Saturday
			I	2	3	4 Independence Day at Ardenwood Parades in Alameda and Danville Visitor Center Open House at all Centers
5	6 California Black Rail Habitat Helpers Volunteer Project at Point Pinole	7	8	9	10 Concert at the Cove at Crown Beach	TANK DISTRICT
12 Wheat Harvest at Ardenwood	13	14	15	16	17	18 Fresh Tracks Hike at Tilden Aquatic Movie Night at Contra Loma
19 Wheat Harvest at Ardenwood	20	21	22	23	24	25 Movie Night at Roberts
26 Wheat Harvest at Ardenwood	27	28	29	30	John Cleese, Sr.	




the strates warmed all CONTRACT OF STREET, OR OTHER this blocker stated of Added Income Ballow NOT THE ROAD OF THE ROAD BALL ma, men thak jula tille top" i And POSTAL DESIGN OF BLAND Holps, William IN THE OWNER ADDRESS THE LOOK AND A IN NATIONA AND AND 1928 Not 425 Kill Mar 789 with salated registers approach and E 7 (JOINT STATES OF BUT Anti- Vietne calificity WE also AND NEUKL SHOLES BOTHE their star fine have able state when and trutch enters that a openante contentito en Decide L'Addre Louiste TH the station where a station of

STATE OF BRIDE AND 100.000 COMPACTO AND AND AND IN MAR. and INSTRUMY PROMINENT IN TERMIN MERCE I support damage writers graters and an annual velocity sports 100000 men 1912200 158 COLORY CALLER A CALLER AND A CALLER AND A CALLER A CALLER A CALLER A CALLER AND A CALLER A CA marrie to Aller 1803, 445,4827 124 THE VER CAN UNLY UNLY THE BOAR STOCKED THE THE REAL ACC VER BOAR DAY STYLEN AND ADD THE ADD TH IN SPECIAL PRODUCTION COUNTY - LAW ADDRESS PROMINENT ADDRESS NAMES OF A PARTY AND A PARTY OF A TRADAT ADDRESS CONTRACT ADDRESS TRADETS AND In ADDRESS STORES ADDRESS ADDRESS TO ADDRESS ADDRESS ADDRESS IN THE 44D ACCOUNT MADE WARDER STOCKED LINEAR VALUES STOCKED BARANES ADDRESS AND ADDRESS SCARD CARDIN ADDRESS VILLED WARDED MAKING COMa matalante da DALL MENTER WARRANT AND AND 10.000 C MOLACTI (C. LODAR WHERE soldier ussell table, po AND ALL DRAFT OF AND A NUMP CALIFORNIA STOCKED M HARRING CONTROL A 100 100 100 100 100

2009

East Bay Regional Park District





Point Pinole Regional Shoreline. Then and now...

Above: Giant Powder Company workers pose at the company's Point Pinole location circa 1898. Giant Powder produced dynamite at this bayside location, and by 1916 Point Pinole had become an industrial center and company town with a railroad station, school, and living quarters for workers. Point Pinole Regional Shoreline today (inset) is a favorite for fishing and hiking. Park visitors can get a glimpse into the park's explosive past in a few remaining relics scattered about the parkland.

Sunday Monday **Tuesday** Wednesday Thursday **Friday Saturday** Giant Powder workers line up for a photo circa 1898. 2 3 5 6 7 8 Aquatic Movie Night at Contra Loma 9 10 Ш 12 13 15 14 Fresh Fracks Concert at the Cove Hike at Crown Beach at Garin 16 19 21 17 18 20 22 Cajun/Zydeco Festival at Ardenwood 23 24 25 26 27 29 30 31

August 2009



Lake Temescal Regional Park. Then and now...

Mills College students go fishing at Lake Temescal in 1939, three years after the park's opening as one of the three original parklands in the newly formed East Bay Regional Park District. A handsome stone building constructed by the Works Progress Administration overlooking the lake still serves today as a rental facility popular for weddings, receptions, and business meetings. Modern-day anglers (inset) provide a colorful contrast in gear and wear to the park's original anglers.

September 2009

Sunday	Monday	Tuesday	Wednesday	Thursday	Friday	Saturday
		I	2	3	4 Native American Day	5 Historic Rail Fair at Ardenwood
6 Historic Rail Fair at Ardenwood	7 Labor Day Open House at all Visitor Centers Historic Rail Fair at Ardenwood	8	9	10	11	12 Papele Festival at Garin
13	14	15	16	17	18	19 California Coastal Cleanup at Various Locations Fresh Tracks Hike at Coyote Hills
20 Little Farm Fair, Tilden	21	22 First Day of Fall	23	24	25	26 75th Anniversary Celebration, Temescal Open House at Black Diamond Mines Movie Night at Shadow Cliffs
27 Kids Can Make a Difference Day at Coyote Hills	28	29	30	31	EAST BAY REGIONAL PARK DISTRICT	




Martin Luther King Jr. Regional Shoreline. Then and now... Martin Luther King Jr. Regional Shoreline, with over six miles of flat, paved trails, has always been a serene and kid-friendly place for bicycling. The park's trails embrace the 50-acre Arrowhead Marsh–a stop on the Pacific Flyway and Western Hemisphere Shorebird Reserve Network– making it an ideal and often-used locale for birdwatchers.

October 2009

Sunday	Monday	Tuesday	Wednesday	Thursday	Friday	Saturday
				I	2	3
4 Gathering of Ohlone Peoples at Coyote Hills		6	7	8	9	10 Rose Hill Cemetery Dedication at Black Diamond Mines Harvest Festival at Ardenwood
II Harvest Festival at Ardenwood	12 Columbus Day	13	14	15	16	17 Cowboy Culture Extravaganza at Sunol
18	19	20	21	22	23	24
25	26	27	28	29	Hote Calbert	31 Halloween





1 11 1 14



WWWWWW must be manufacture

c. 1930s-40s

a said

Martinez Regional Shoreline. Then and now...

The wheat ship Forester lies offshore circa 1930s-40s, exactly where the schooner's hull lies today off Martinez Regional Shoreline. Granger's Wharf, the Martinez Wharf, and the Shell Oil pier and storage tanks are visible in the background. The old Benicia Bridge, railroad only at that time, was expanded in the 1960s to carry automobiles. Today, the Martinez pier and marina and the California Delta can be seen from the shoreline park's higher elevations (inset).

November 2009

Sunday	Monday	Tuesday	Wednesday	Thursday	Friday	Saturday
I Daylight Savings Time Ends (set clocks back one hour)	2	3 Election Day	4	5	6	7
8	9	10	11 Veterans' Day	12	13	14
15	16	17	18	19	20	21
22	23	24	25	26 Thanksgiving Day	Turkey Day Hikes at all Visitor Centers	28 Final Mine Tours of the Season at Black Diamond Mines
29	30	View of wheat ships offs	hore Martinez shoreline.			Photo: CCC Historical Society



Coyote Hills Regional Park. Then and now...

The Bayview Trail, winding around Coyote Hills Regional Park's South Marsh, offers bayside views for hikers, bicyclists, birdwatchers, and nature lovers of all varieties. The Fremont park's varied history ranges from a 2,000-year-old Tuibun Ohlone shellmound site to the remnants of a 1960s NIKE missile site (inset). The park's visitor center specializes in portrayals of Ohlone life, including display of a park staff-constructed tule reed boat made according to Native American methods.

December 2009

Sunday	Monday	Tuesday	Wednesday	Thursday	Friday	Saturday
		-	2	3	4	5 Christmas at Ardenwood
6 Christmas	7 Pearl Harbor	8	9	10	II Holiday Splendor– Patterson House	12 Holiday Splendor– Patterson House Tour
at Ardenwood	Remembrance Day				Tour at Ardenwood	at Ardenwood
13 Holiday Splendor– Patterson House Tour at Ardenwood	14	15	16	17	18	19
20	21 First Day of Winter	22	23	24	25 Christmas Day	26
27	28	29	30	New Year's Eve		Photo. Michael Keulogy





he original East Bay Regional Park District Board of Directors, elected in 1934 on the same ballot that established the Park District: Top row (I-r): Director August Vollmer; Nil Annonson, Works Progress Administration Director; Director LeRoy R. Goodrich; Frank A. Kittridge, National Park Service Director; Roy C. Smith, National Park Service Inspector; Elbert M. Vail, the Park District's first General Manager. Seated (I-r): Thomas J. Roberts, Park District Secretary; John McLaren, superintendent of Golden Gate Park; Charles Lee Tilden, Park District

Ardenwood Historic Farm. Some things never change...

Ardenwood Historic Farm's mission is to keep the past alive as a working nineteenthcentury, Victorian-era farm. The Patterson Estate was established by George Patterson, a Forty-Niner who made it rich not in the gold fields but in the rich soil of southern Alameda County. Today, the restored Victorian mansion, gardens, and working historic farm showcase the lifestyle and agricultural practices of the 1870s, complete with an operating horsedrawn train that offers tours of the 200-acre farm.

East Bay Regional Park District 2950 Peralta Oaks Court P.O. Box 5381 Oakland, CA 94605-0381 www.ebparks.org

TDD	
24-hour Information and Park Brochures Requests	
	To download park brochures online, visit www.ebparks.org/parks.
Job Hotline	. I-888-EBPARKS (I-888-327-2757), press option 5, then I, then I.
Picnic Reservations	I-888-EBPARKS (I-888-327-2757), press option 2, then I.
Camping Reservations	I-888-EBPARKS (I-888-327-2757), press option 2, then I.

Visitors Centers:

Ardenwood Historic Farm, Fremont	I-888-EBPARKS x4504
Black Diamond Mines Regional Preserve, Antioch.	I-888-EBPARKS x4506
Coyote Hills Regional Park, Fremont	1-888-EBPARKS x4519
Crab Cove Visitor Center, Alameda	I-888-EBPARKS x4520
Del Valle Regional Park, Livermore.	I-888-EBPARKS x4524
Garin Regional Park, Hayward	I-888-EBPARKS x4530
Sunol-Ohlone Regional Wilderness, Sunol	I-888-EBPARKS x4559
Tilden Botanic Garden, Tilden Regional Park, Berkeley	I-888-EBPARKS x4507
Tilden Nature Area Environmental Education Center, Tilden Regional Park, Berkeley	I-888-EBPARKS x4564

East Bay Regional Park District Board of Directors:

Whitney Dotson Ward I	Ayn Wieskamp Ward 5
John Sutter Ward 2	Beverly Lane Ward 6
Carol Severin Ward 3	Ted Radke Ward 7
Douglas Siden Ward 4	Pat O'Brien General Manager

Cover: Outdoor barbecues were as popular in the late 1930s as they are today. This photo, taken at Tilden Regional Park's Lake Anza, contrasts not only swimsuit fashions and automobile styles, but also Civilian Conservation Corps-era stone barbecue pits with today's modern metal barbecues (inset), many designed to accommodate the disabled.



East Bay Regional Park District 2950 Peralta Oaks Court P.O. Box 5381 0akland, CA 94605-0381 2400 CA 94605-0381

